

WORLD Resources Institute

# Looking back. Moving ahead. CARPE II $\rightarrow$ CARPE III

USAID CARPE partners meeting 27 January 2014

Matthew Steil, Congo Basin Manager, WRI's Forest Initiative

## Overview

- WRI institutional presentation and focus
- Main focus/objectives under CARPE II
- Main achievements under CARPE II
- Outline of SCAEMPS approach
- Advice for CARPE III effectiveness

# World Resources Institute (WRI)

- Global research organization working at intersection between environment and development
- Focus on climate, energy, food, forests, water, cities/transport, governance
- Central Africa = forests and governance
- WRI as "cross cutting" organization in CARPE II



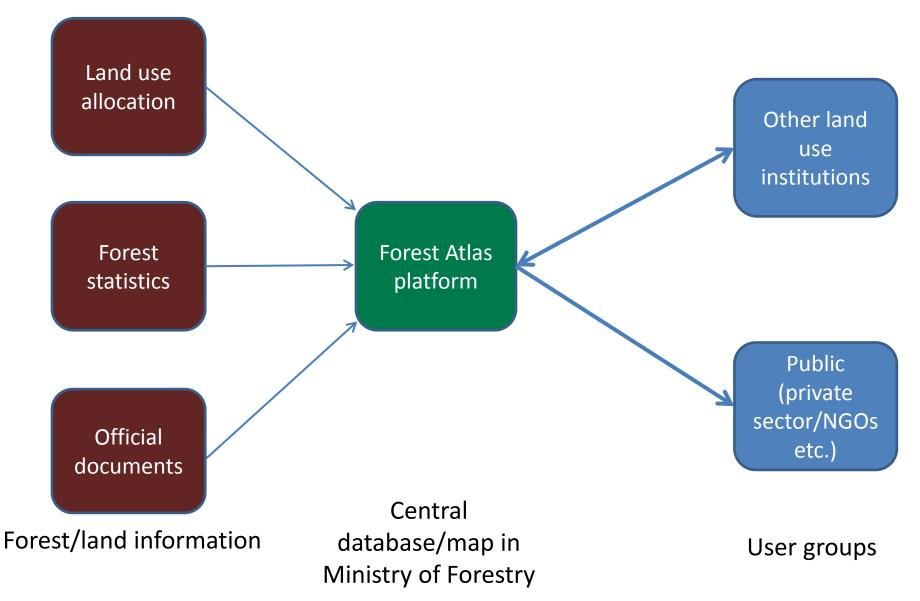


# CARPE II focus


- IRs 3.2, 3.3 and 3.4
- Improve quality/access to forest information
- Build information management systems
- Invest in local capacity




# **Forest Atlas Structure**



### **Forest Atlases**



Reference information





Forest use information

Land use planning

Monitor resource extraction

Address conflicting land use claims


Increase measures of accountability

Improve overall forest management and governance

# **CARPE II: Results**



Rapport





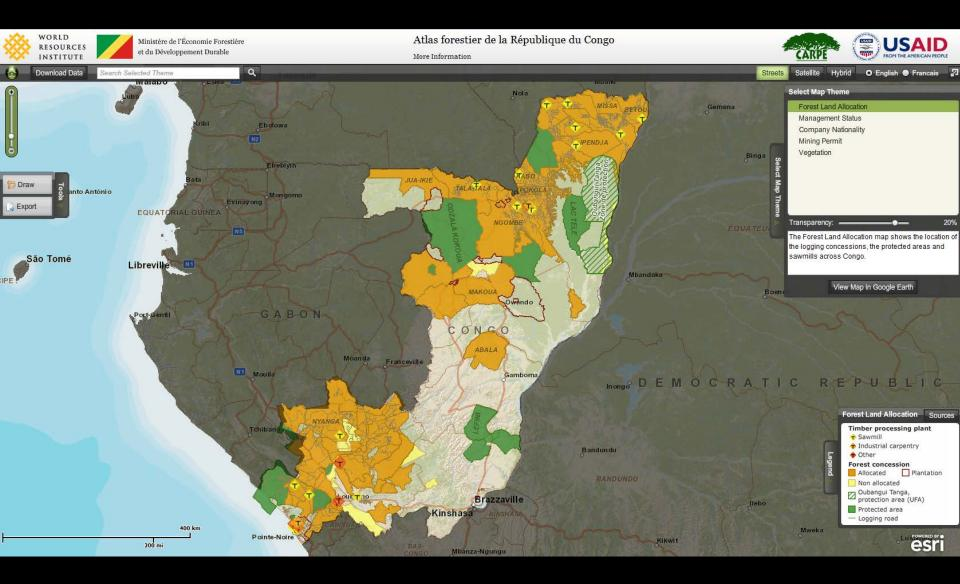
DVD

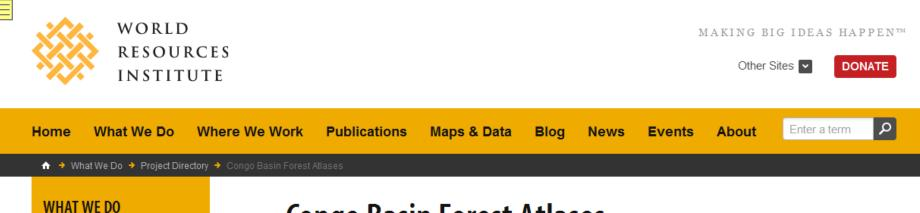
Atlas Forestal Interactivo de la República de Guinea Ecuatorial Interactive Forest Atlas of Equatorial Guinea Version 1.0 | 2013

### Internet:

http://www.wri.org/our-work/project/congo-basin-forest-atlases/

# CARPE II: Results





## Congo Basin Forest Atlases

The Forest Atlas is a dynamic tool that helps decision-makers in the region achieve sustainable management of forest resources through strengthened land use planning and monitoring.

The Congo Basin Forest Atlases are a living forest information system, merging the latest technology in remote sensing and GIS with ground-truthing to monitor and sustainably manage forests. WRI works in the following Congo Basin countries: Cameroon, Central African Republic, Congo, Democratic Republic of Congo, Equatorial Guinea, and Gabon.



 Project Home
 Cameroon
 Central African Republic
 Congo
 DRC
 Equatorial Guinea
 Gabon

### BLOG

Topics

**Project Directory** 

**Top Outcomes** 

**Our Approach** 

Support our Work

Equatorial Guinea Increases Protected Forests by 63 Percent, Shows New Atlas November 13, 2013

### PUBLICATIONS



Interactive Forest Atlas of Equatorial Guinea

Interactive Forest Atlas of Congo - Atlas Forestier

Interactif du Congo (Version 3.0)

### **RELATED MAPS & DATA**



Gabon: Évolution de l'Approbation des CFAD



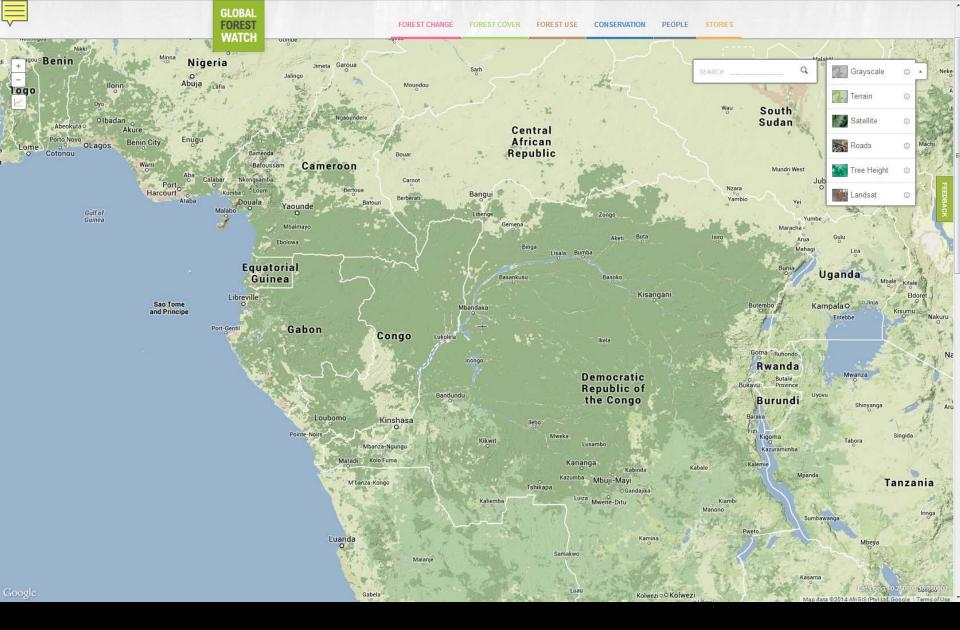
La République

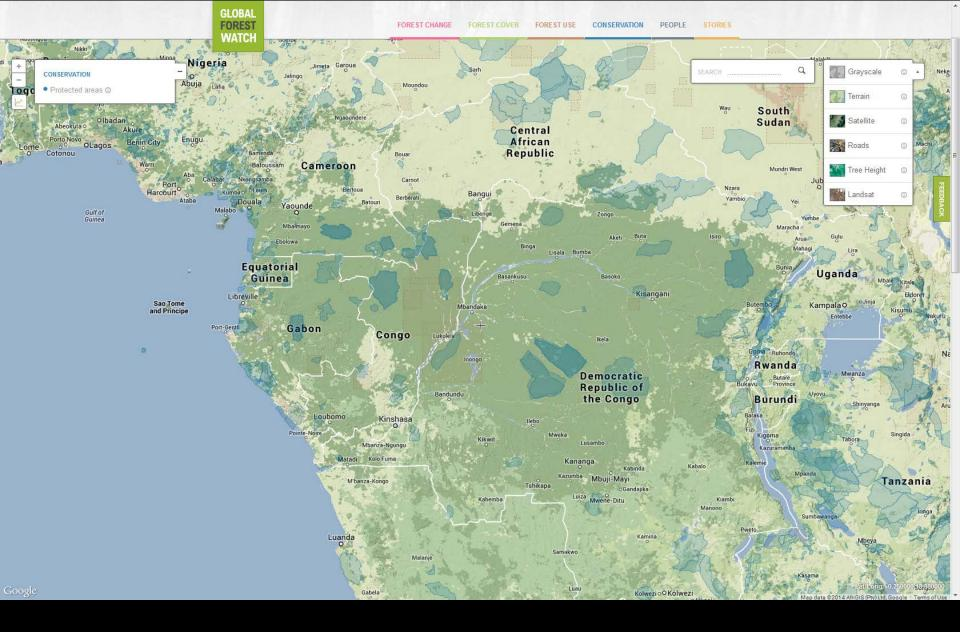
# CARPE II: Results (capacity building)

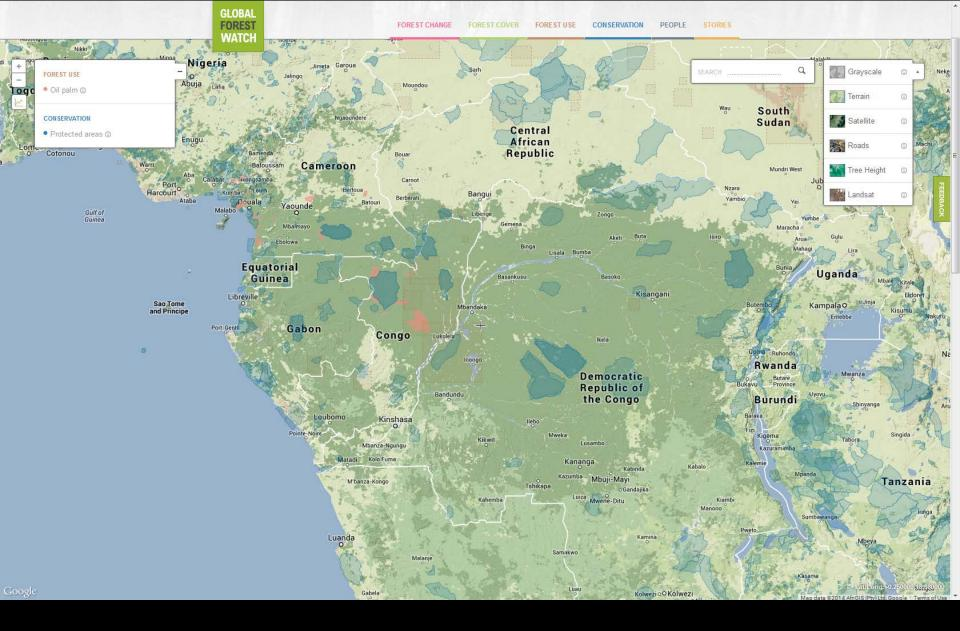
# 1015 forest stakeholders received technical training (> 3 days)

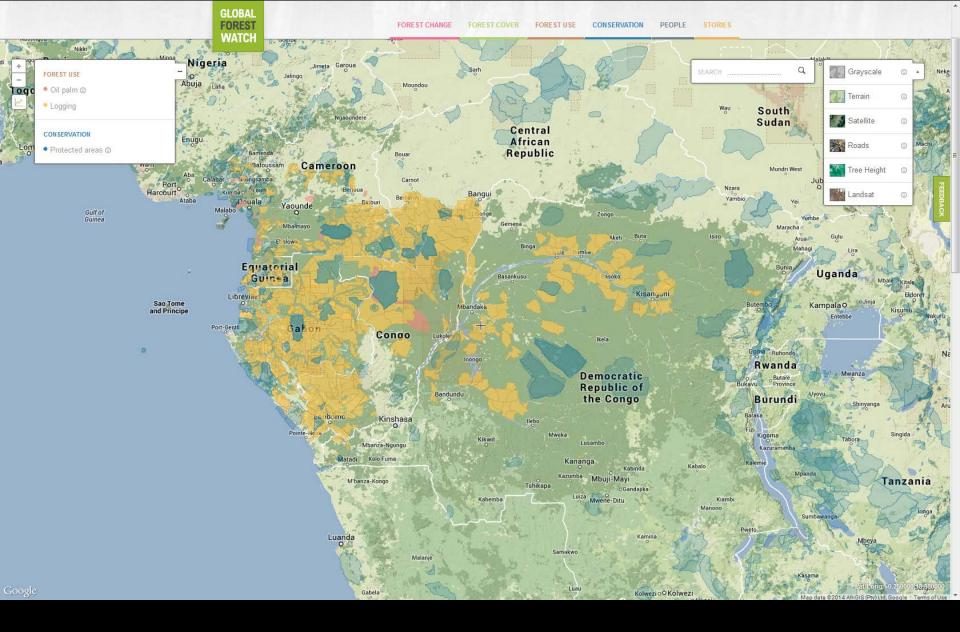


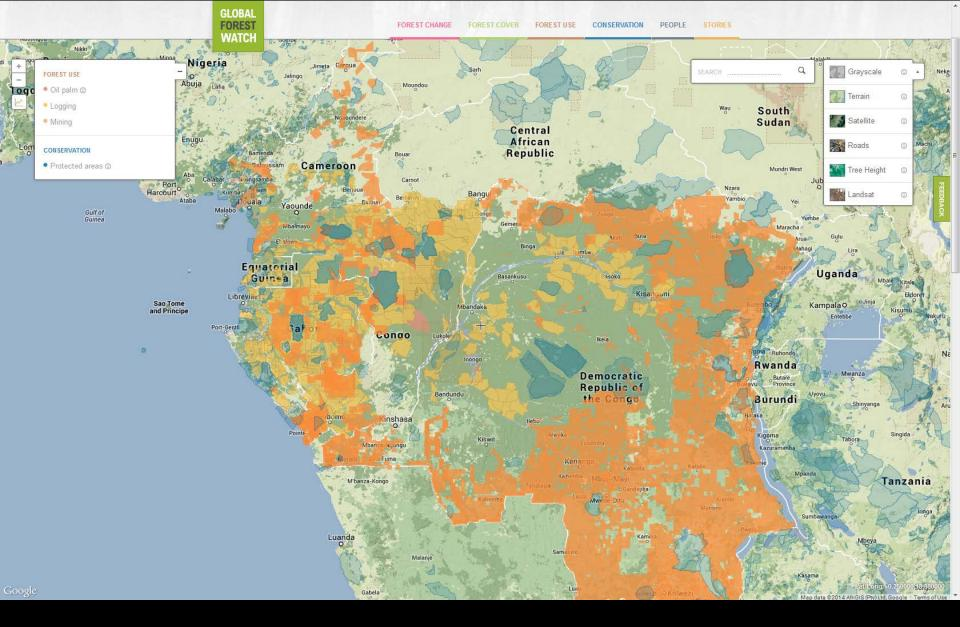


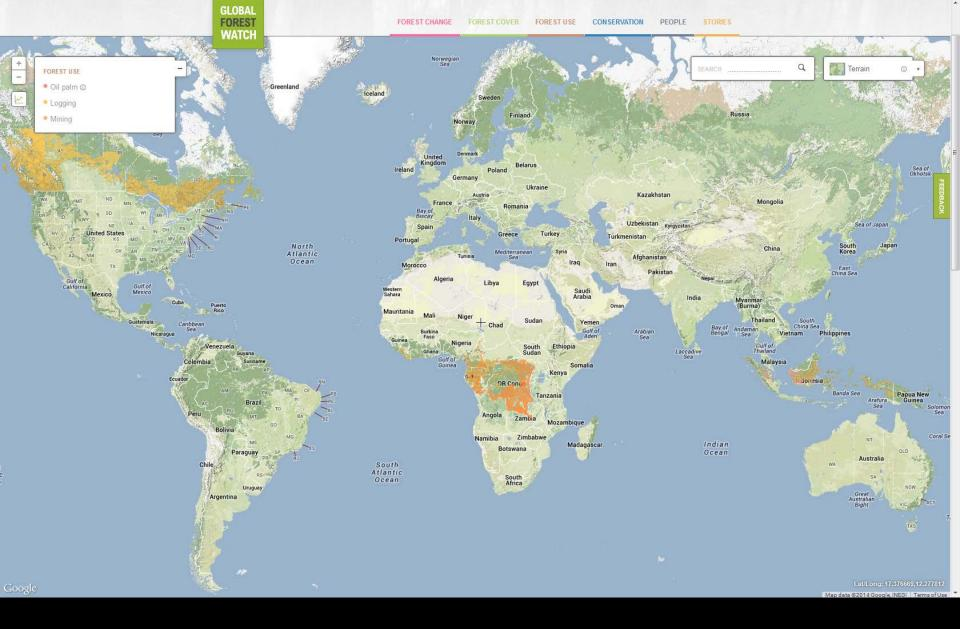










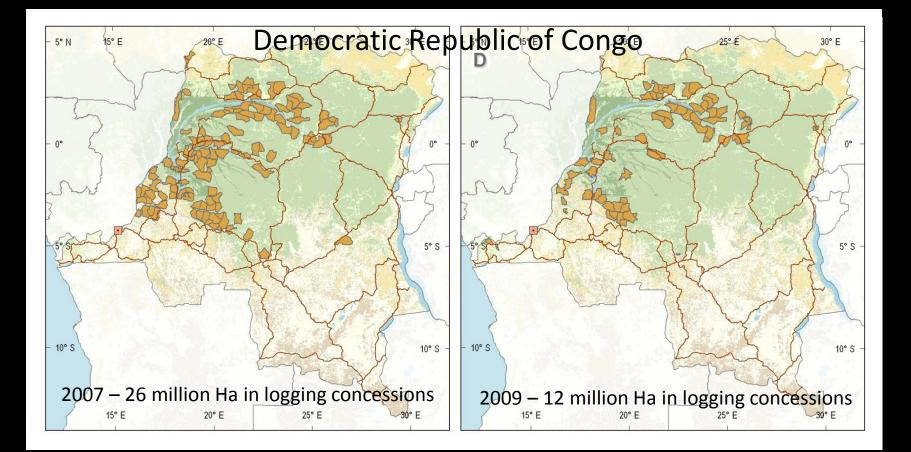


# **CARPE II** success stories

- Significant change in mindset, re: transparency
- Vast increase in access to forest information
- Measured reductions in illegal logging
- Improved coordination between land use administrations and partners
- Substantial increases in local technical capacity
- Significant increases in Protected Area network, Forest Concessions under management plans and/or Certification
- Notable rise in areas under Community Forests (Cameroon) and out of Forest Concessions (DRC)



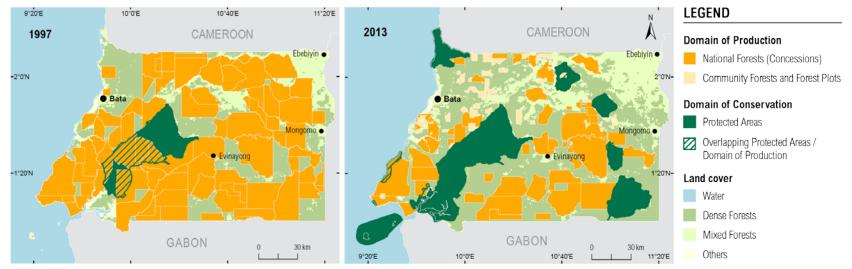
# **DRC: Reduced logging**





# Eq. Guinea: increase in PAs

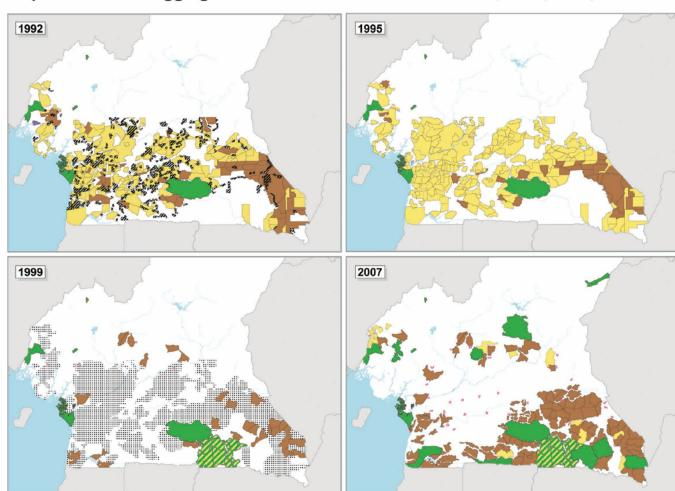
#### Land Use Change in the National Forest Reserve, 1997-2013



Sources: Domain of Conservation and Production: Ministry of Agriculture and Forestry (MAB), 2013; Vegetation: UCL, JRC, and SDSU, 2008.







### Map 6. Status of Logging Titles and Protected Areas for 1992, 1995, 1999, and 2007

Data sources:

 Logging titles and other uses (1995, 1999, and 2007): Interactive Forestry Atlas of Cameroon, Version 2 (Cameroon Ministry of Forestry and Wildlife / World Resources Institute, 2007).

Resources Institute, 2007). - Forest licences and "petits titres" (1992): UNEP-WCMC, 1996, digitized by WRI, 2008. - Protected areas: Interactive Forestry Atlas of

 Protected areas: Interactive Forestry Atlas of Cameroon, Version 2 (Cameroon Ministry of Forestry and Wildlife / World Resources Institute, 2007), updated with "fiche synthétique des aires protégees du Cameroun" (FORAC, 2007) and World Database on Protected Areas (UNEP-WCMC, 2007).

 Cameroon administrative boundaries, hydrology, settlements, and coastline: Interactive Forestry Atlas of Cameroon, Version 2 (Cameroon Ministry of Forestry and Wildlife / World Resources Institute, 2007).

- 1. Forest Management Units.
- Note: "Petits titres" overlap with licences.
   "Petits titres" not available.

Petits titres" not availa
 Note: Data incomplete.

Valid logging titles		92	199			99	20		Protected areas (IUCN	
Licences: 1992, 1995 FMUs <sup>1</sup> : 1999, 2007	Area (hectares)	Percentage of Total Area	Area (hectares)	Percentage of Total Area	Area (hectares)	Percentage of Total Area	Area (hectares)	Percentage of Total Area	categories I-IV)	
Active	2,898,700	22.1	1,910,400	16.8	1,693,600	99.1	5,557,200	88.6		
Not active	7,155,000	64.5	9,458,000	83.2		-	642,500	10.2		
Status unknown	20,100	0.2	-	-	-	-	-	-		
"Petits titres" <sup>2</sup>	1,723,600	13.2	Unknown <sup>3</sup>	Unknown <sup>3</sup>	-	-	Unknown <sup>3</sup>	Unknown <sup>3</sup>		
Sales of Standing Volume (SSV)	-	-	-	-	15,9004	0.94	71,200	1.1		
	11,797,500	100%	11,368,400	100%	1,709,500	100%	6,270,900	100%		
Conservation		-	-		867.000	N/A	867.000	N/A		

concessions

# CARPE II: Remaining needs

- Improve links policy  $\leftarrow \rightarrow$  monitoring
- Real time access to information
- Rich datasets, low utility
- Inclusion of all land use sectors
- Improve links between actors
- Improve policy participation

# CARPE III → SCAEMPS

Strengthening Central Africa Environmental Management and Policy Support (SCAEMPS)

- IR 3: Policy and regulatory environments supporting sustainable forest and biodiversity conservation established
- IR 4: Capacity increased and strengthened at regional, national and local levels to monitor forest cover change, greenhouse gas emissions and biodiversity



# **SCAEMPS** implementing partners



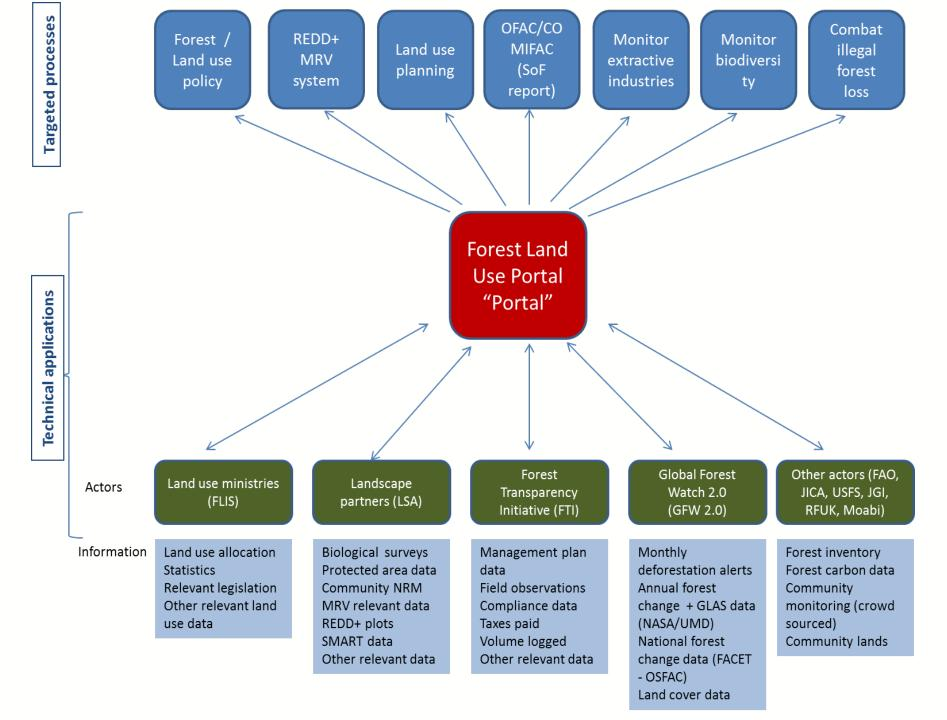


- Major program partners: MECNT, MEFDD, CODELT, OGF, CAGDF, UMD/NASA, OSFAC, FAO
- Steering committee

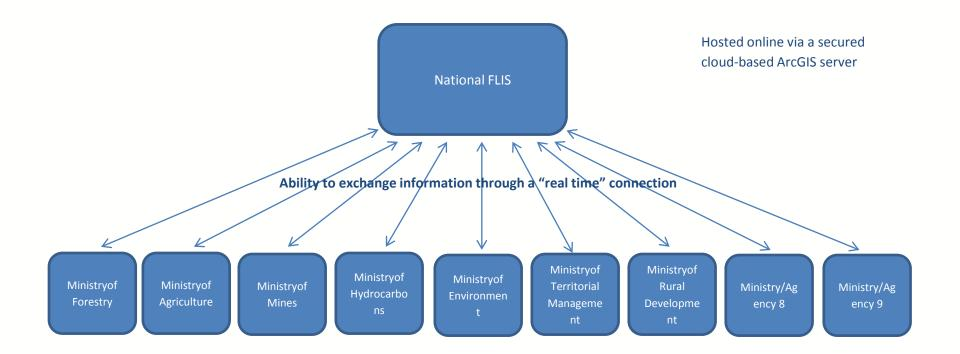
# SCAEMPS: Program objectives

- Increase access to and application of coordinated, high quality, and timely information about forests and land use for NRM and REDD+ policy implementation.
- Build the capacity of government, civil society, and forest communities to develop, implement, and monitor NRM and REDD+ policies through open and inclusive processes.



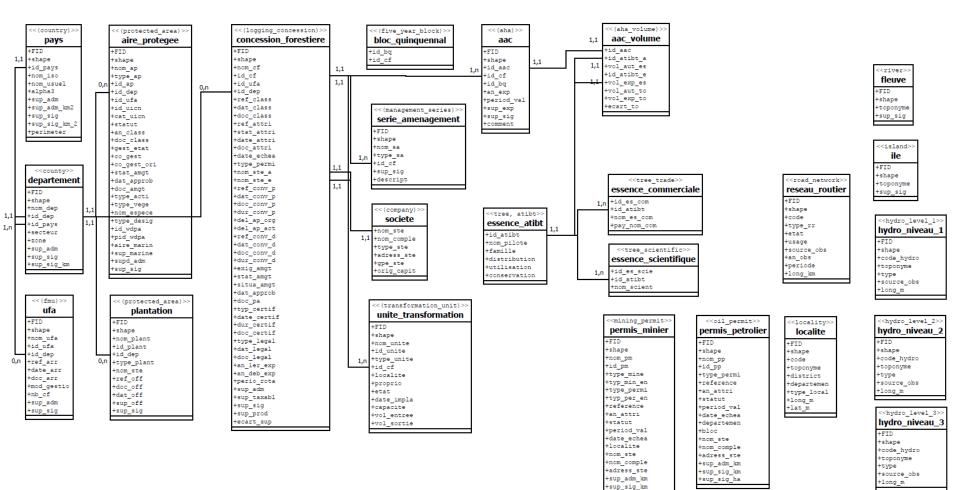


# Forest Land use Information System (FLIS)



Linking all land use ministries through a single integrated GIS platform

### Congo Atlas database structure



+sup\_sig\_ha

# The Landscape Application (LSA)

Enabling landscape actors to collect, manage and share information across landscapes and between landscapes and national actors

Possible content:

- Biological surveys
- Wildlife crime data
- SMART datasets
- CBNRM information
- Ground truthed forest clearing or MRV datasets
- Land use planning

# The Forest Transparency Initiative (FTI)

Tracking indicators on compliance of extractive industries (timber)

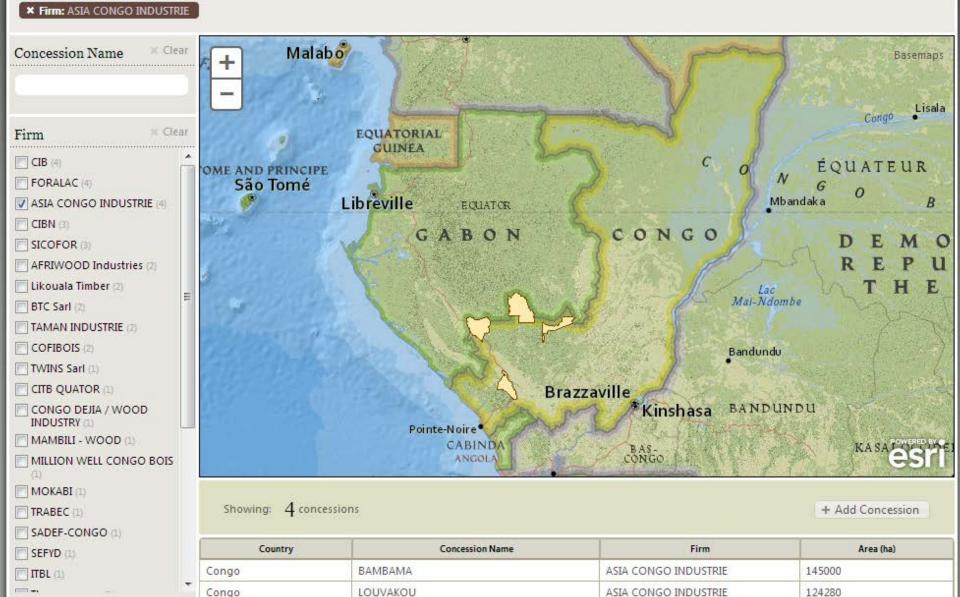
Possible content:

- Monitor logging management plan
- Track anti-poaching efforts in concessions
- Legality indicators linked to Lacey Act, EUTR, FLEGT
- Community and social contracts



### YOUR SEARCH

#### × Start over



ASIA CONGO INDUSTRIE

ASIA CONGO INDUSTRIE

139000

15274

MATSANGA

NGONGO-NZAMBI

#### WHAT'S THIS?

The Forest Transparency Initiative is a dynamic online database for site and company level Congo

Congo



### ASIA CONGO INDUSTRIE

Upload Logo	Name	ASIA CONGO INDUSTRIE	
	HOME/CORPORATE		
	Email (corporate)	Email address (corporate)	
	Address (corporate)	Physical address (corporate)	
	City (corporate)	KUANTAN	
	Phone (corporate)	+60129467400/+2425243688	
	Province (corporate)	Province (corporate)	
	Postal Code (corporate)	Postal Code (corporate)	
	Country (corporate)	Malaysia	×
	URL (corporate)	URL (corporate)	
	LOCAL		

Email (local)	Email address (local)
Address (local)	BP. 272 / 302
City (local)	Dolisie
Phone (local)	Phone (local)
Province (local)	Province (local)

Concessions	Data	About	Resources	Adm	iinistrati	on		English	] Français
Ø Fo	rest Tra	nsparenc	y Initiativ	e				E	2
Firm	ASIA CONG	O INDUSTRIE							
Concession	BAM	IBAM	A						
Details F	EGT	Management	Taxes	Observa	ations				
LOGGING FIRM					C	ONCESSION			
ASIA CONGO IND Malaysia	USTRIE KUA	ANTAN				Title	ВАМВАМА	)	
			Choose d	ifferent fir	715	Reference	5201		
LEASING FIRM							🗇 Add reference document		
ASIA CONGO IND Malaysia	USTRIE KUA	ANTAN				Allocation Reference	Convention CAT n° 01/MEFE/CAB/DGEF du 20		
GEOGRAPHY			Choose d	ifferent fir	m		👘 Clear uploa	d	
Locatio	20						CG_ARR_1913_AV_Asia Congo.pdf.pdf		
	ea Official			145,000	ha				
	GIS			144,029		Classification Reference	Arrêté 512/MEFE/CAB		
	Taxable				ha		🗇 Clear uploa	d	
	Product	tive			ha				
Neighbori Protected Are		I protected are	:ð				CG_ARR_512_AsiaCongoInd.pdf.pdf		
						Concession Period	20 Jan 2006 to 20 Jan 2021		

m		ongo industrie	1		
Details	FLEGT	Management	Taxes	Observations	s
	<b>egality</b> Official regi Firm not su		*	PRINCIPLE	Social obligations The company involves civil society and local and indigenous populations in the management of its concession and respects the rights of these populations and workers.
<ul> <li>✓ 2 Loggi</li> <li>● ≥ 2.1</li> <li>● ≥ 2.2</li> </ul>	<b>ng rights</b> Certificate o Periodic lice	of exploitation enses		CRITERION	3.2 Respect for local populations The company respects the rights, customs and practices of local and indigenous populations in accordance with national legislation and regulations and international conventions.
• • 3.2	Stakeholder Respect for	is r involvement local populations ices and customs		INDICATOR	3.2.2 Local commitments The company meets its commitments with respect to local and indigenous populations.
• • 3.3	Local comr Compensa Conflict res	tion olution		VERIFICATION	3.2.2.1 Terms and conditions/Memorandum of understanding  Add verification
● → 3.5 \ ▼ 4 Fores	Norkers' ri <mark>g</mark> t managen	nent and taxation		VERIFICATION	3.2.2.2 Inspection report of the Departmental Forest Economy Office
• • 4.21	Environmer	ntal impact ntal laws nt documents		VERIFICATION	3.2.2.3 Report of the committee monitoring and reviewing the management plan  Add verification
● → 4.5   ● → 4.6		Street Stre			Add Verification ×
<ul> <li>+ 4.8</li> <li>+ 4.9</li> <li>+ 4.10</li> </ul>	limber pro Contributio Tax return:	cessing ns to local developm s	ient		Add a comment
	Taxes paid Subcontra				

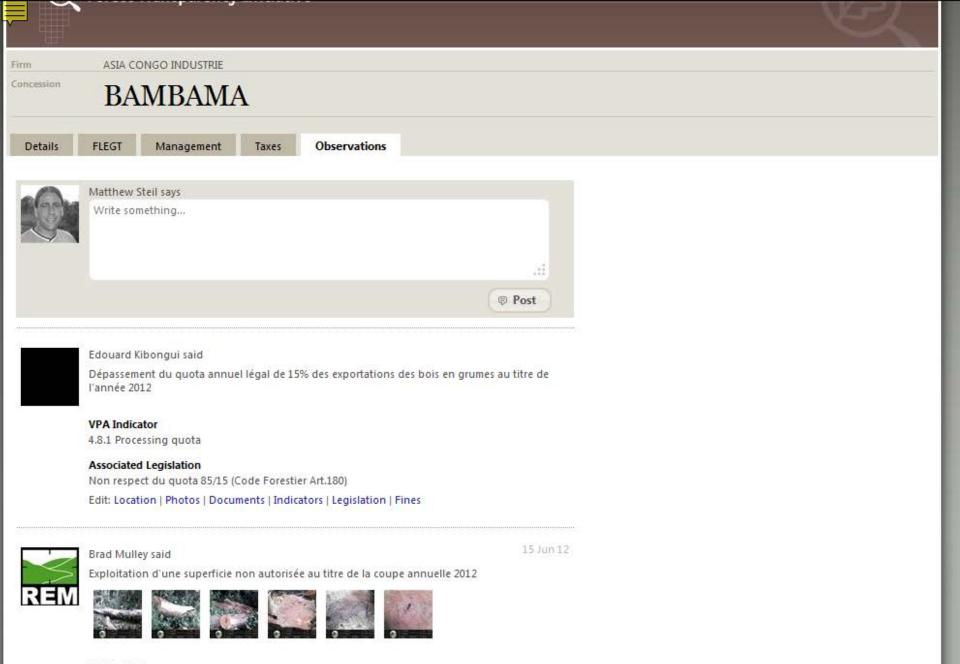
Concessions	Data	About	Resources	Administration	English Français
Ø	Forest Tr	ansparen	cy Initiative		(5~3)
					E
Firm	ASIA CON	GO INDUSTRIE			
Concession	BAN	/IBAM	[A		
Dataila	FUECT		Taura	Observations	
Details Concession L		Management	Taxes	Observations	
CONCESSIONE	ever laxes				

Register	Annual Summary			
Year	Taxes Accrued	Taxes Paid	Balance	% Paid
	26,498,513 XAF	20,005,943 XAF	6,492,570 XAF	75.49 %
2011	21,982,545 XAF	21,982,545 XAF	0 XAF	100.00 %
2012	85,268,479 XAF	85,298,068 XAF	-29,589 XAF	100.03 %
Total	133,749,537 XAF	127,286,556 XAF	6,462,981 XAF	95.16 %

Concessio	ns Data	About	Resources	Administration	English Français
Ø	Forest Tr	ansparen	cy Initiative		E)
Firm	ASIA CON	GO INDUSTRIE			
Concession	BAN	IBAN	IA		
Details	FLEGT	Management	Taxes	Observations	
	Level Taxes				
Register		Summany			

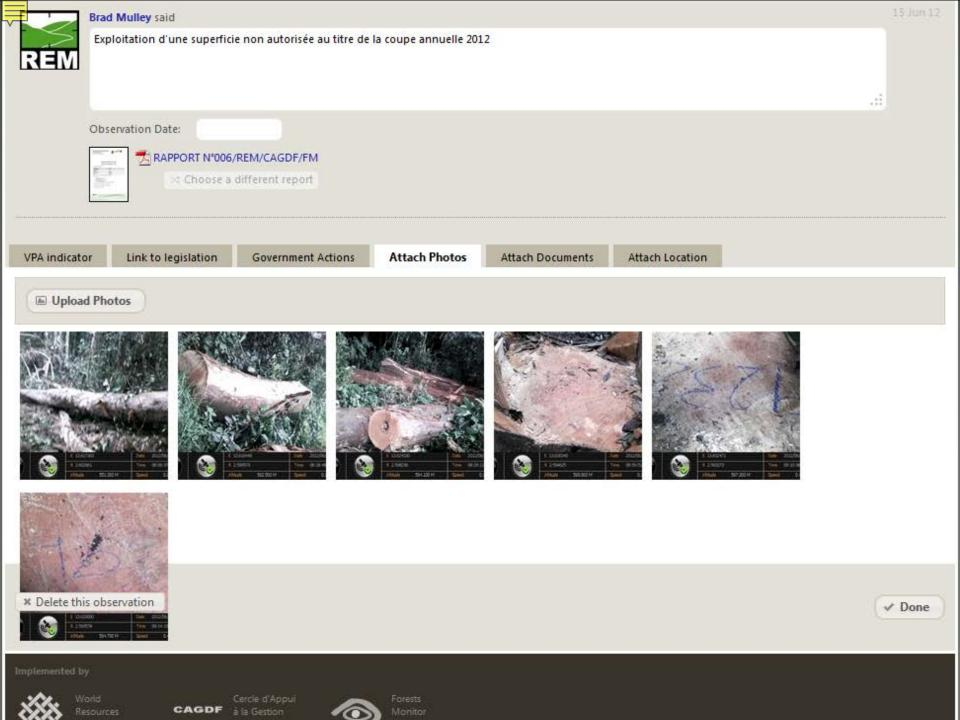
Date Date	Description	Taxes Accrued	Taxes Paid	Documentation
butt	Balance forward	26,498,513	20,005,943	Documentation
1.0				
1 Dec 2011	Felling tax	21,982,545	21,982,545	dec.JPG
1 Jan 2012	Felling tax	3,917,038	3,917,038	janv.JPG
1 Feb 2012	Felling tax	13,184,556	13,184,556	💼 fev.JPG
1 Mar 2012	Felling tax	13,507,553	13,507,553	imars.JPG
1 Apr 2012	Felling tax	19,830,430	19,860,019	💼 avr.JPG
1 May 2012	Felling tax	15,189,887	15,189,887	
1 Jun 2012	Felling tax	19,639,015	19,639,015	🧾 juin.JPG
Click to add				
		133,749,537	127,286,556	

DIX -NEUF	eque non endossable sauf au profit d on endossable cheque except to a find MILLIONS HUIT CENT SO	l'un établissement de crédit ancial institution	PCI Banque Commerciales
FRANCS CFA Al'ordre de TRESOR Pu To the order of	and the second second	TIX THE MILLE DIX -	FCFA 19. 860.019 XX
Payable au Congo		ALAT DOLISIE	Le / The 29.11.2012
POINTE NOIRE	<ul> <li>Numéro de compte – 37107053897 20 ASIA CONGO INDUSTRIES AVENUE DE LA FRONTIERE IMMEUBLE LOBO POINTE NOISE</li> </ul>	=	1 73.
- Nº de Chèque Code ( Nº 1806 /12/20,2	POINTE-NOIRE	A	(87)
héque N"	LA CONGOLAISE DE Capital de 10.000.000.000 FC. Avenue Amilcar CABRAL BRAZZAVILLE - REPUBLIQUE D RCCCM Brazzaville 06/8/58	B.P.F.CFA	***10.860.925*****
OUE OUE CER	Capital de 10.000.000.000 F.C. Avenue Amitar CABRAL BRAZZAVILE - REPUBLIQUE C RCCM Brazzaville 06/8/58	EA. B.P.F.C.F.A 2254664	***10.860.925***** ****
GHERE CER Pay against, this non endorsable cheque	Capital de 10.000.000.000 F.C. Avenue Amilcar CABRAL BRAZZAVILLE - REPUBLIQUE C RCCM Brazzaville 06/8/58 ssable sauf au profit d'un établissement except to a financial institution UBLIC ************************************	EA. BU CONGO 2254664 t de crédit * * * * * * * * * * * * * * * * * * *	
A l'ordre de To the order of	Capital de 10.000.000.000 F.C. Avenue Amilcar CABRAL BRAZZAVILLE - REPUBLIQUE C RCCM Brazzaville 06/8/58 ssable sauf au profit d'un établissement except to a financial institution UBLIC ************************************	EA. B.PFCFA 2254664 t de crédit * **********************************	**************************************



VPA Indicator 4.4.2 Logging within boundaries

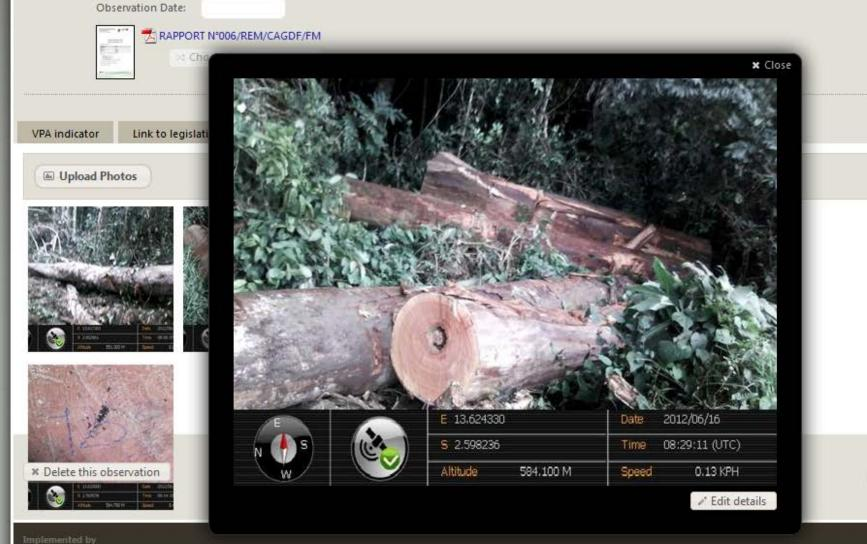
Associated Legislation





#### Brad Mulley said

Exploitation d'une superficie non autorisée au titre de la coupe annuelle 2012



CAGDF

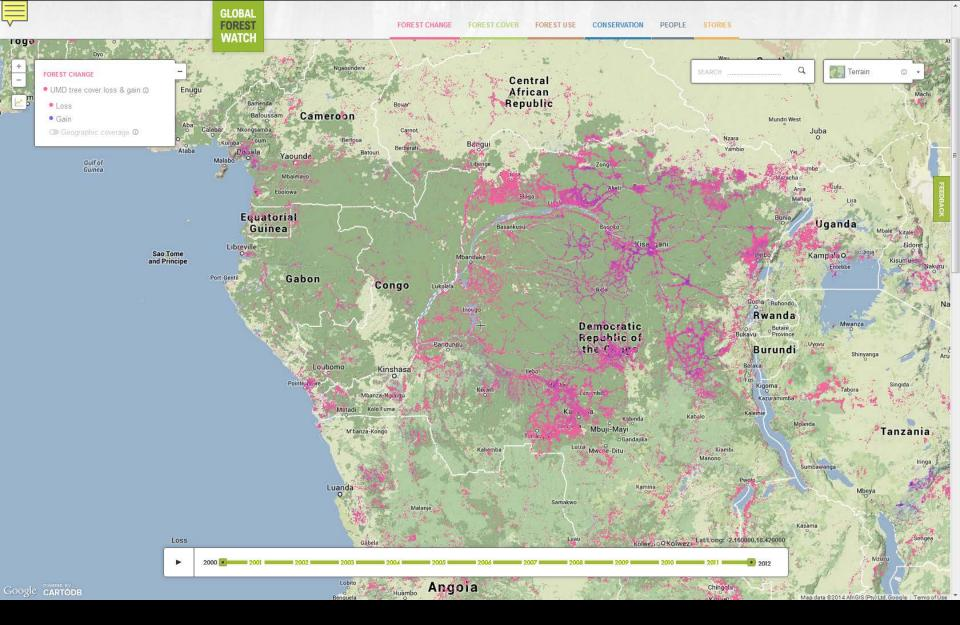


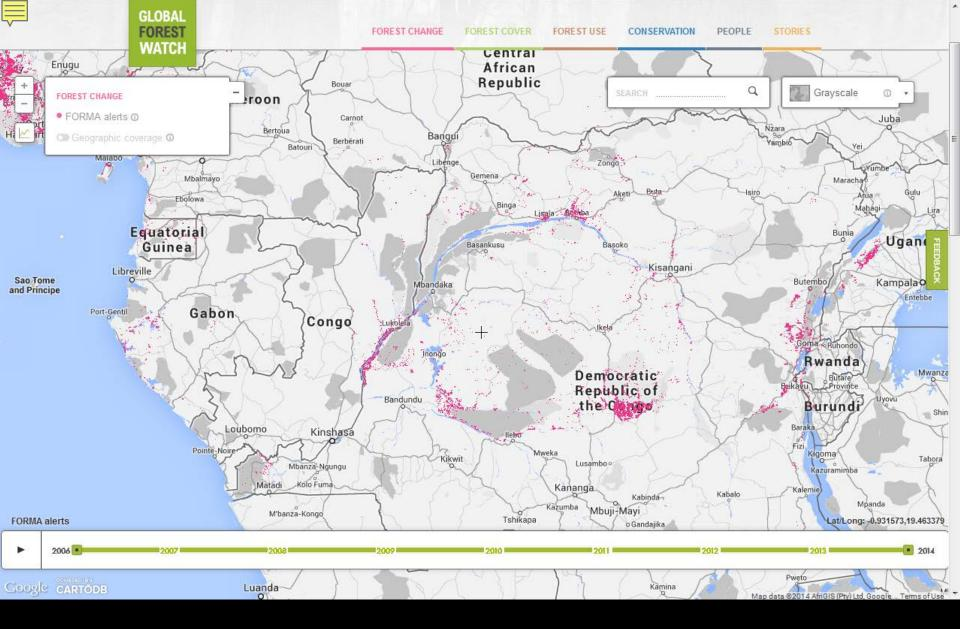
✓ Done

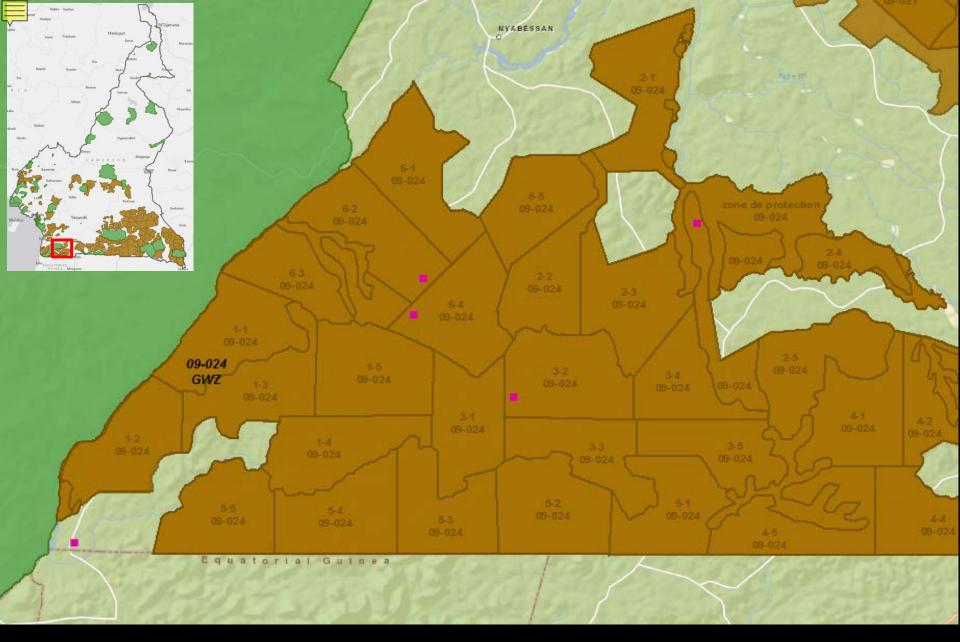


**× Firm:** ASIA CONGO INDUSTRIE **× Firm:** FORALAC

Search × Cle	ar	Showing: 43 Observations					
		ID	Observation	Observer	Firm	Concession	Observation Date
Firm × Clea	ar	169	1 Eveus, 4 Louvounga et 1	Edouard Kibongui	FORALAC	LOUESSE	30 Apr 13
	*	156	Dépassement du quota annuel	Edouard Kibongui	ASIA CONGO	LOUVAKOU	11 Apr 13
Acme Logging, INC (1)	Ξ	155	Dépassement du quota annuel	Edouard Kibongui	ASIA CONGO	NGONGO-NZAMBI	11 Apr 13
ADL (6)		154	Dépassement du quota annuel	Edouard Kibongui	ASIA CONGO	MATSANGA	11 Apr 13
		153	Dépassement du quota annuel	Edouard Kibongui	ASIA CONGO	BAMBAMA	11 Apr 13
CIB (3)		144	Intérruption et reprise à 1 la	Edouard Kibongui	FORALAC	LOUESSE	10 Apr 13
		143	Coupe de 416 pieds, tous, des	Edouard Kibongui	FORALAC	LOUESSE	10 Apr 13
	-	142	Coupe en sus de 182 pieds	Edouard Kibongui	FORALAC	LOUESSE	10 Apr 13
Observer × Clea		141	Non déclaration des bois	Edouard Kibongui	FORALAC	LOUESSE	10 Apr 13
	ar	140	Coupe des arbres des essences	Edouard Kibongui	FORALAC	LOUESSE	10 Apr 13
Brad Mulley (26)		138	Coupe audela dela validité de	Edouard Kibongui	FORALAC	LOUESSE	10 Apr 13
Edouard Kibongui (17)		137	Absence du marteau forestier	Edouard Kibongui	FORALAC	LOUESSE	10 Apr 13
		136	Surcharge dans les carnetsde	Edouard Kibongui	FORALAC	LOUESSE	10 Apr 13
Concession × Cle	ar	135	Les espèces de certaines	Edouard Kibongui	FORALAC	KOLA	10 Apr 13
	*	134	Coupe en sus d'un (1) pieds de	Edouard Kibongui	FORALAC	KOLA	10 Apr 13
		133	Coupe de cinq (5) pieds de	Edouard Kibongui	FORALAC	KOLA	10 Apr 13
	-	132	Non mise à jour de carnets de	Edouard Kibongui	FORALAC	KOLA	10 Apr 13
		53	Absence des dates d'abattage	Brad Mulley	FORALAC	NKOLA	7 Dec 12
		47	L'okoumé 802 découvert	Brad Mulley	FORALAC	NKOLA	6 Aug 12
MATSANGA (4)		48	Exploitation de bois d'essence	Brad Mulley	FORALAC	NKOLA	6 Aug 12
NGONGO-NZAMBI (1)	-	49	Fausse déclaration d'essence et	Brad Mulley	FORALAC	NKOLA	6 Aug 12
		50	Sous-estimation des volumes	Brad Mulley	FORALAC	NKOLA	6 Aug 12
FLEGT-VPA Indicators Cle	ar	91	Coupe de 19 m3 d'Eveus	Brad Mulley	FORALAC	LOUMONGO	2 Jul 12
4.11.1 Forestry taxes (9)	<b>^</b>	88	Absence des marques de	Brad Mulley	FORALAC	LOUMONGO	21 Jun 12
4.6.1 Logging complies with regulations and	E	89	Non déclaration et	Brad Mulley	FORALAC	LOUMONGO	20 Jun 12
management plan (9)							

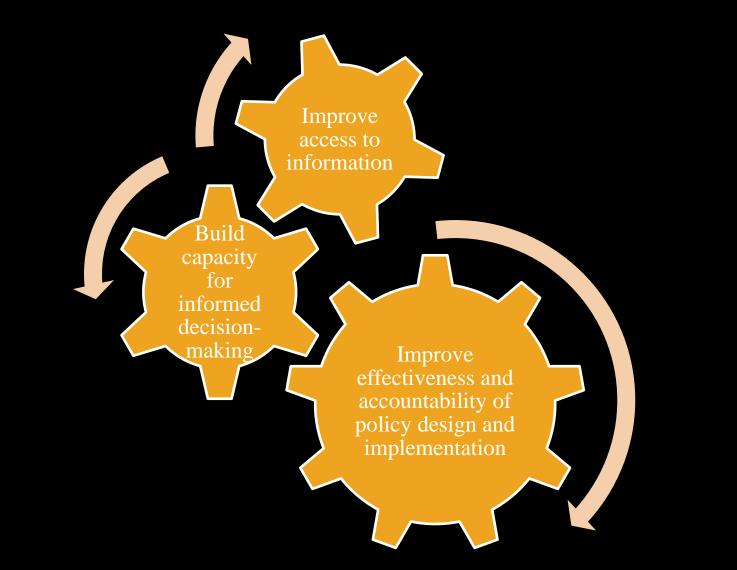






Forest cover change January 2010 - May 2013

#### SCAEMPS: Policy approach







# Policy Area 1: REDD+ policies and programs

- Ensuring design of national and sub-national REDD+ programs is transparent, inclusive, and responsive to stakeholder inputs
- Promoting robust social and environmental safeguards as a critical element of REDD+ programs
- Strengthening the enabling environment for good governance of REDD+ (e.g., legal and institutional frameworks)



### Policy Area 2: Land use planning and resource allocation

- Improving the quality and coordination of national level land use planning processes
- Enhancing the transparency and accountability of processes to allocate of concessions and other resource use contracts
- Strengthening the legal rights of forest communities and indigenous peoples



## Policy Area 3: Forest and biodiversity management

- Addressing gaps in legal frameworks
- Strengthening local management capacity to support decentralization of natural resource governance
- Improving monitoring and enforcement of extractive activities



#### CARPE III: Recommendations

- Simplest, most effective approach
- Maximize leveraging contribution of each actor
- Ensure activities respond to needs on ground
- "Tied" deliverables between partners
- Engage governments and CSOs from outset
- Use binding agreements (e.g. MOUs)

### Thanks!



